Is Your Town Ready for FEMA's Release of New Flood Maps?



Agenda

- Introduction Beth Torpey NVDA; Water Quality Planner
- Overview of FEMA map roll-out process and timeline - Ned Swanberg
 VTDEC; Flood Hazard Mapping
 Coordinator - Regional Floodplain Manager
- Demonstration of what the new maps might look like - Sacha Pealer VTDEC; Northeastern River Scientist & Floodplain Manager
- What's next? Alison Low NVDA; Planner AICP CFM



June 2023 Update

FEMA Flood Maps and Bylaws for the Northeastern Vermont Region


Ned Swanberg
ned.swanberg@vermont.gov
VTDEC Flood Hazard Mapping Coordinator



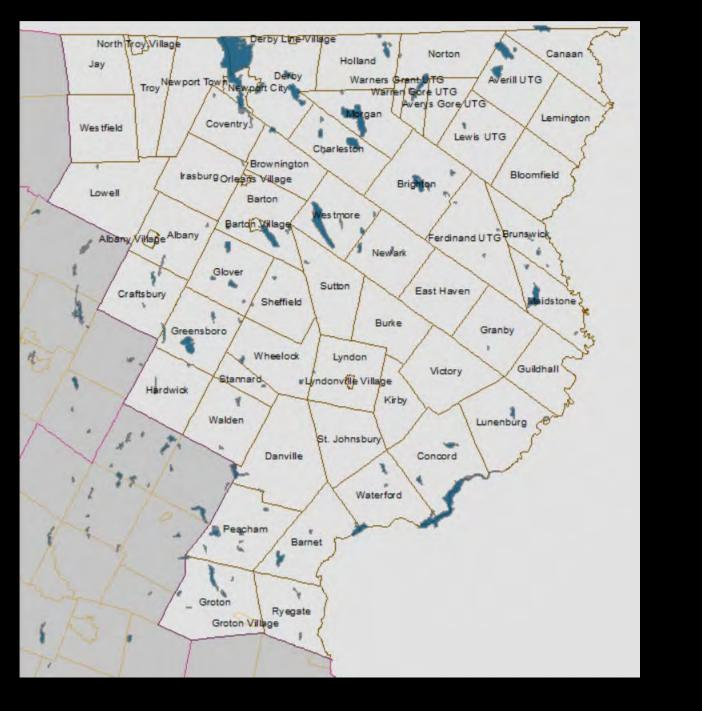
- Municipal Officials and Communities
- Northeastern Vermont Development Association (NVDA)
 Alison Low AICP CFM <u>alow@nvda.net</u>
 Beth Torpey <u>btorpey@nvda.net</u>
 Jesse Noone <u>inoone@nvda.net</u>
- VT DEC River Corridor and Floodplain Protection Program <u>www.FloodReady.vt.gov</u>, <u>www.FloodTraining.vt.gov</u> and VTDEC <u>bit.ly/flood-manager</u>


Sacha Pealer, CFM <u>Sacha.Pealer@vermont.gov</u> Ned Swanberg, CFM <u>Ned.Swanberg@vermont.gov</u>






- 1. Map Update Process
- 2. Bylaw Update Process
- 3. Model Bylaws for *No Adverse Impact*





Floodplain Natural and Beneficial Functions

- Store and move floodwater, ice, debris
- Keep water clean (trapping sediments, nutrients)
- Enrich soil
- Recharge water supply
- Provide space for agriculture, forestry
- Wildlife and natural communities
- Recreation, beauty, inspiration
- Reduce flood levels and flood power.

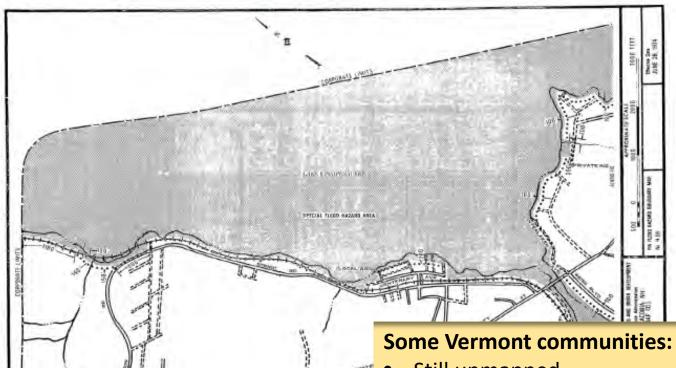






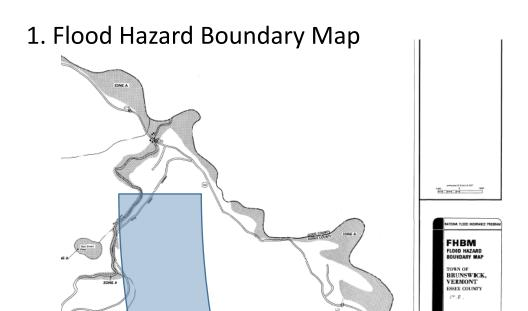
History of the Mapping Program

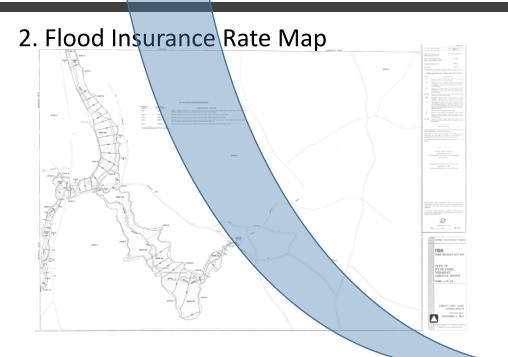
FEMA




- NFIP established in 1968
- Mandatory purchase of flood insurance (Flood Insurance Protection Act of 1973)
- Many communities joined quickly
- HUD/Federal Insurance Administration rushed to put out maps
 - Flood Hazard Boundary Maps (or FHBMs)
- SFHA "blobs" all Zone A
- Old topographic maps

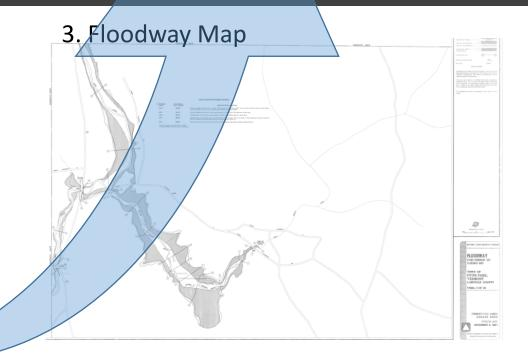
- Still unmapped
- Paper FHBM
- Paper FIRM
- Paper FIRM + Floodway maps
- Paper FIRM with Floodways





4. Digital Flood Insurance Rate Map





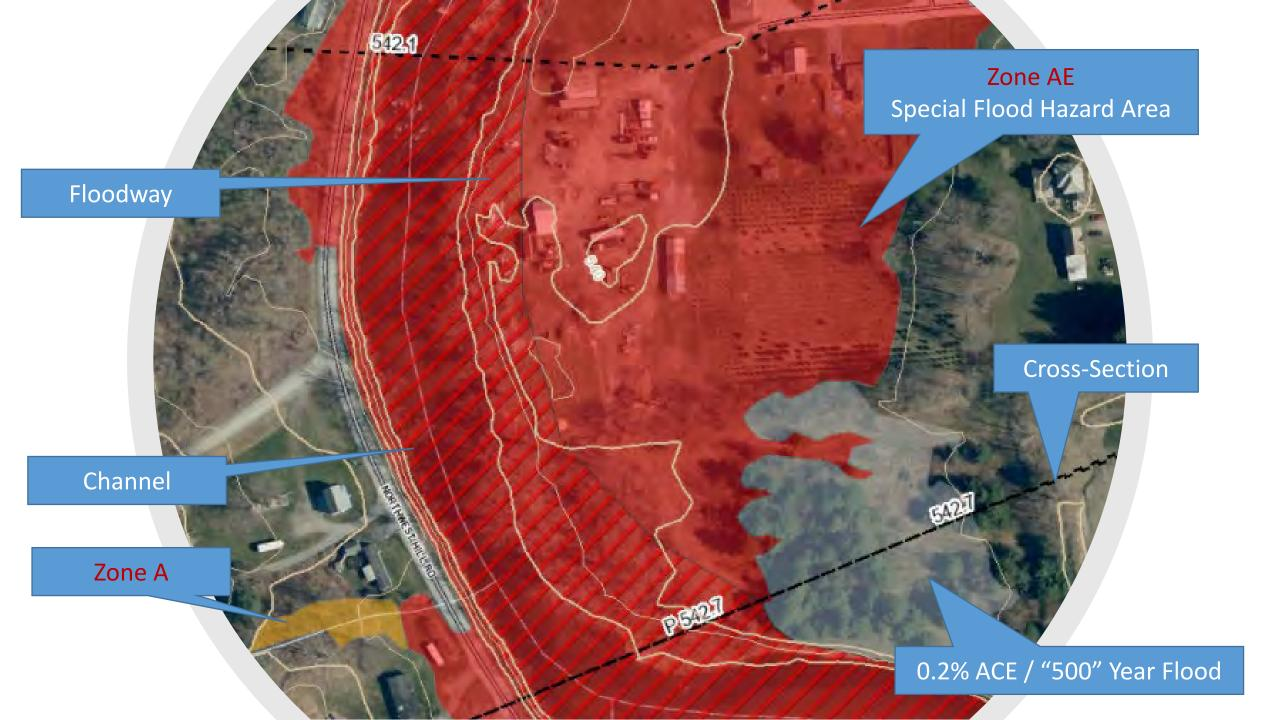


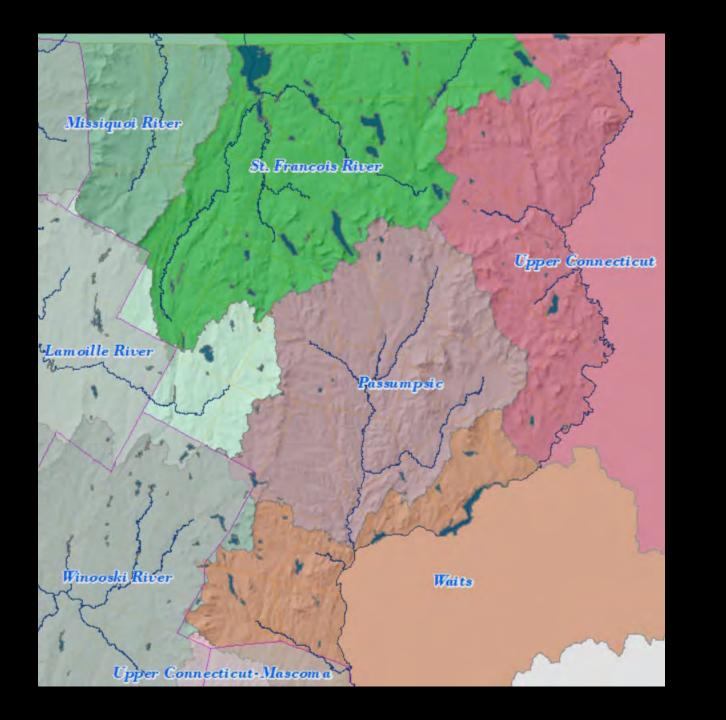
A few Municipal DFIRMs before 2007:

Bradford, Hardwick, Jay, Montgomery, Newbury, Stowe, Wolcott

County-wide DFIRMs – FEMA Map Modernization Program

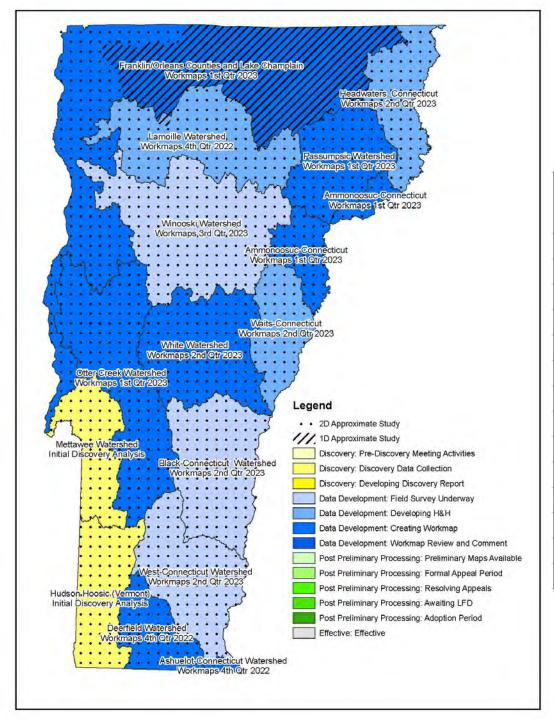
- 09/28/2007 Windsor
- 09/28/2007 Windham
- 08/28/2008 Rutland
- 07/18/2011 Chittenden
- 03/19/2013 Washington
- 12/02/2015 Bennington





Mapping Process Overview Bylaw? Plan? Projected riojecteu reliminary ective **Work Map Discovery Prep** Meeting Meeting **Deadline** Effective Preliminary Community Coordination and Outreach (CCO) Issuance Flood Study Review Meeting Resilience Discovery Meeting Meeting 6 Risk MAP Proliminary Product Production Discovery Engineering FIRMAdoption Flood Hazard Mapping & Flood Risk Data Development FIRM Public Notification Resilience Community Continues Mittgeton Actions Appeal Process Rasolve Appeals PoetPreliminary FIRM Process **Projected LFD** COMMUNITYENGAGEMENT MITIGATION PLANNING SUPPORT





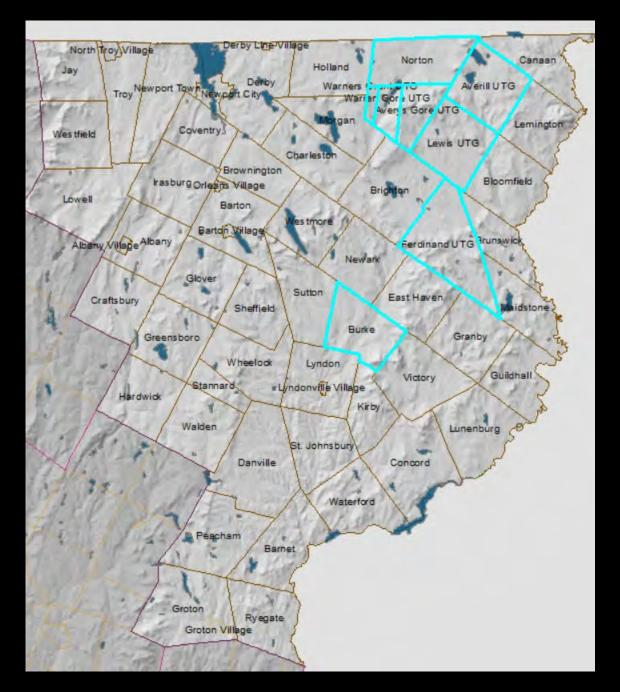
Projected Last Work Map Meetings

County	Last WMM	Prep Deadline	
Franklin	Summer 2023	Fall 2025	
Grand Isle	Summer 2023	Fall 2025	
Orleans	Summer 2023	Fall 2025	
Chittenden	Winter 2024	Spring 2026	
Lamoille	Winter 2024	Spring 2026	
Caledonia	Winter 2024	Summer 2026	
Essex	Winter 2024	Summer 2026	
Orange	Winter 2024	Summer 2026	
Washington	Winter 2024	Summer 2026	
Windsor	Winter 2024	Summer 2026	
Addison	Fall 2024	Winter 2027	
Bennington	Fall 2024	Winter 2027	
Rutland	Fall 2024	Winter 2027	
Windham	Fall 2024	Winter 2027	

After the last
Work Map
Meeting
we have
~ 2 years to
get ready.

bit.ly/fema-map-update

	NFIP	Non-Participating	May need a	Adopt by	Last Work Map Meeting	Likely Prep
	Communities	Communities	Plan Update	Ballot?	in the County	Deadline
NVDA Region	46	16	2	12?	Orleans - Summer 2023 Caledonia - Winter 2024 Essex - Winter 2024	Fall 2025 Summer 2026 Summer 2026



St. George

Shrewsbury

Brandon

Elmore

Huntington

Hyde Park

Norton

Averill UTG

Averys Gore UTG

Ferdinand UTG

Lewis UTG

UTG

Warners Grant UTG

Warren Gore UTG

Burke

Enosburg Falls Village

Georgia

Mount Holly

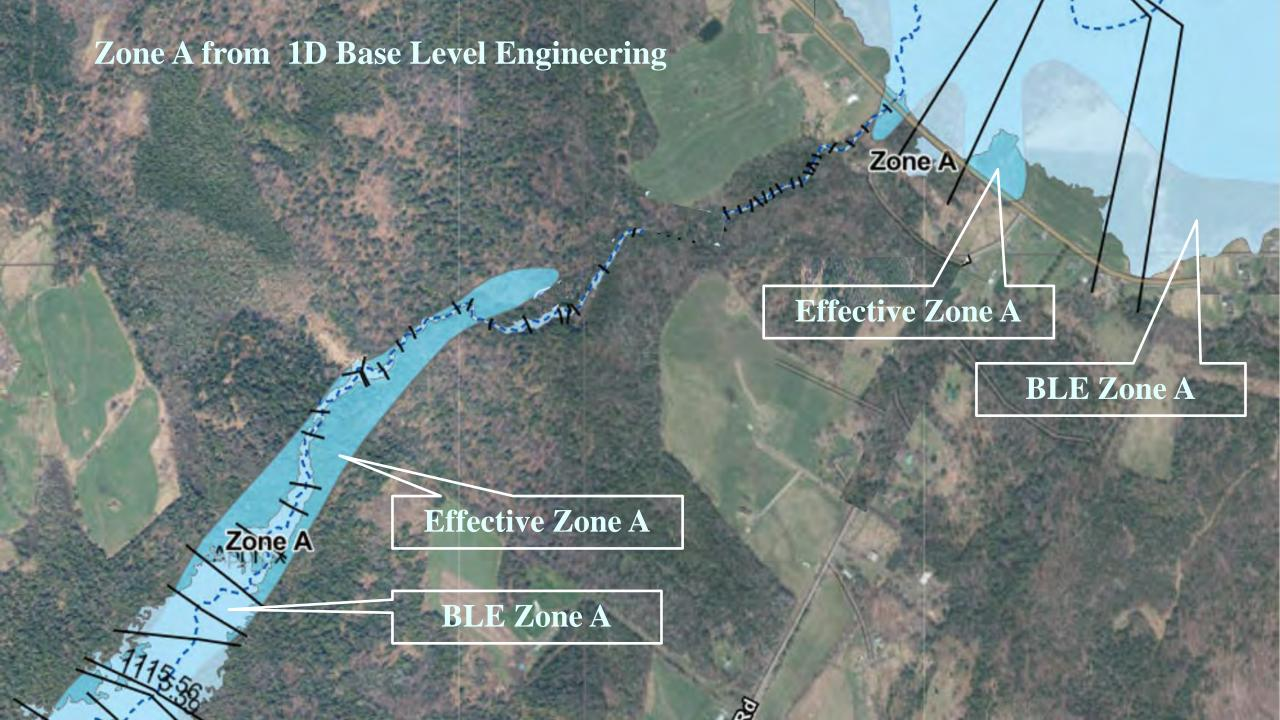
Reading

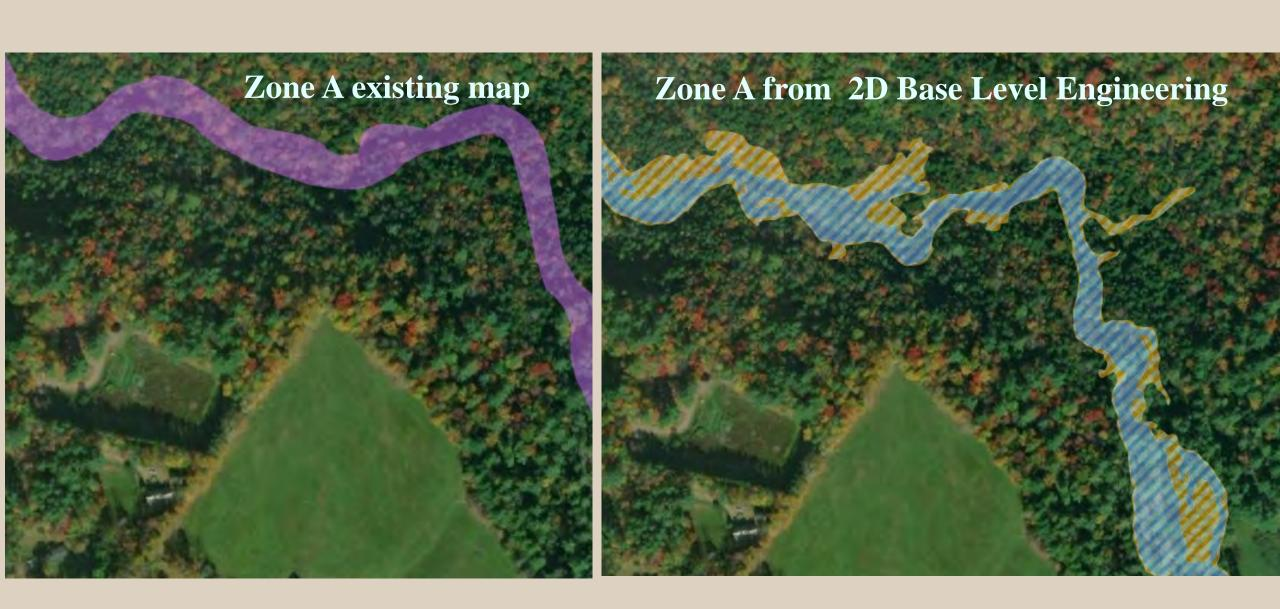
Community
bylaws that
have been
recently
reviewed
and verbally
"okayed" by
FEMA
Region 1.

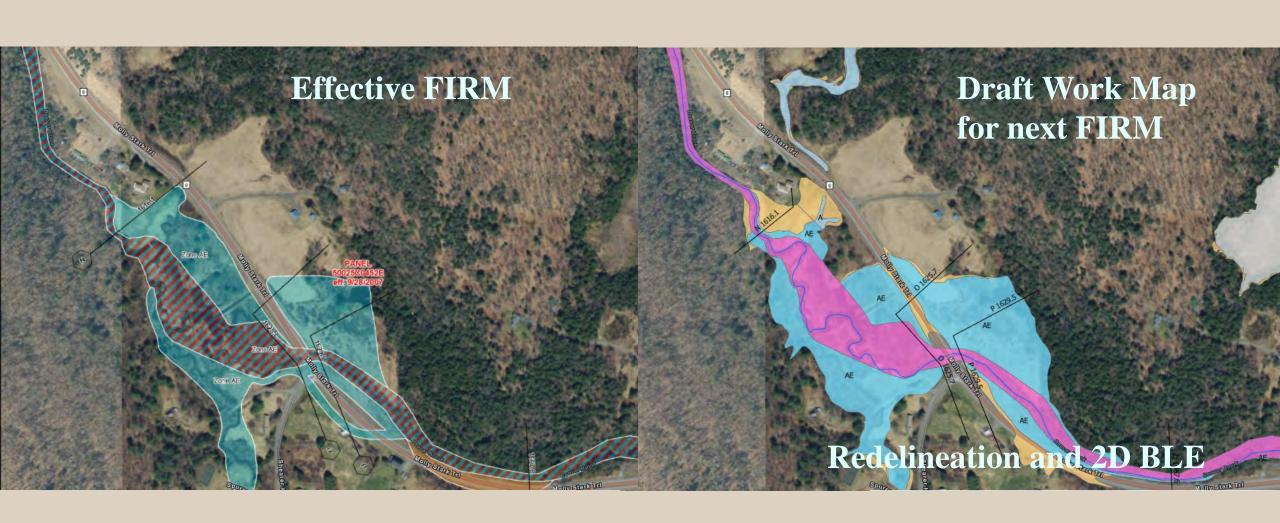
FEMA Flood Studies Underway

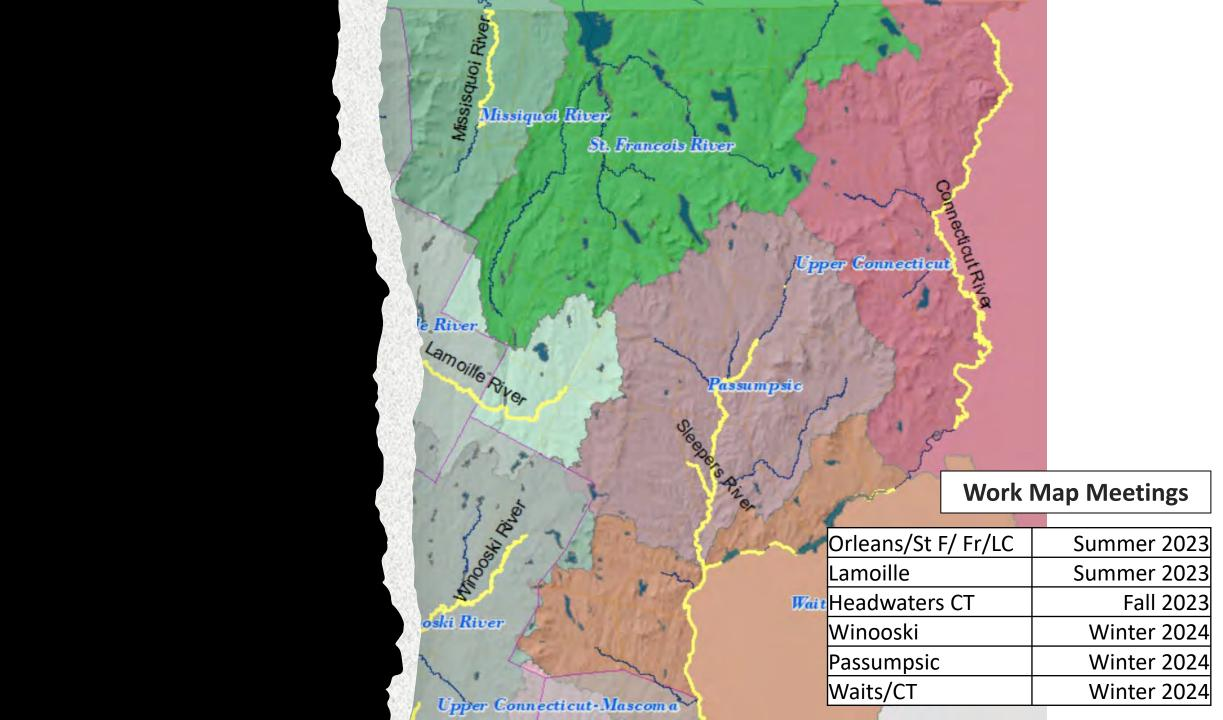
- 1. Zone A from 1D or 2D Base Level Engineering (BLE)
- 2. Redelineated Zone AE using the new 1' contours
- 3. **Detailed studies** on portions of the : Connecticut, Lamoille, Missisquoi, Passumpsic, and Sleepers Rivers











No Adverse Impact - Model Bylaws

1. River Corridor Protection

Don't build closer than what is already there.

Leave room for rivers

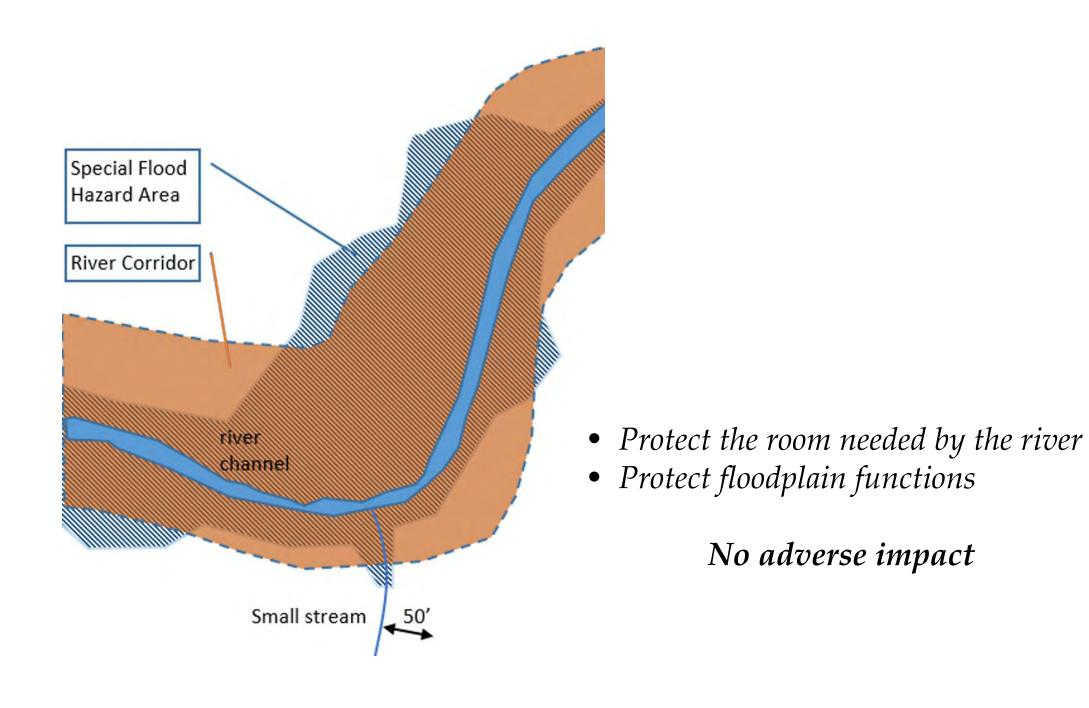
2. Special Flood Hazard Area

No net fill

Lowest floor 2 feet above flood water

Let floodplains work for all of us.

Don't increase the risk for those already at risk.



Town of _____

Flood Hazard and River Corridor Bylaw

- **I. Statutory Authorization and Effect**
- II. Purpose
- III. Summary Table: Development Review in Hazard Areas
- **IV. River Corridor Protection**
- V. Flood Hazard Area Protection
- **VI. Other Provisions**
- VII. Administration
- **VIII. Definitions**

Within the River Corridor don't build closer than what's already there.


No net fill in the Special Flood Hazard Area.

Lowest Floor Elevation at least two feet above the base flood.

No Adverse Impact Stand Alone Model

bit.ly/model-regulations


Why not add fill in a floodplain?



- •Fill deflects flood waters toward and onto other land
- •Increases flood water heights, power, and erosive damage.

Why Two Feet Above the Floodwater?

- Floods come in **many** sizes. Many small. Some larger.
- At the edge of the SFHA there is **more than a 1: 4 chance** of experiencing a flood during a 30-year mortgage.
- The mapped Base Flood is determined by the **past** record.
- Redelineated reaches will reflect old hydrology from **before Tropical Storm Irene**.
- Precipitation has been increasing since the 1970s.
- We don't know what's coming to our communities.
- The higher the Lowest Floor the safer from damage.
- The higher the Lowest Floor the less costly to insure.
- It is easier to avoid disaster.

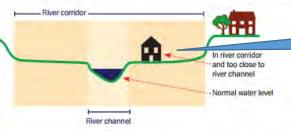


Why protect River Corridors?





Structure built in river corridor is vulnerable to damage as the river channel changes over time.



2. Flooding Event



Structure in river corridor is flooded during high water (flooding) event.



3. Attempt to Protect Property after Flooding



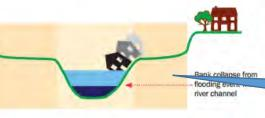
In an attempt to prevent property damage, physical barriers are erected. As a result, the river is confined and flows faster, scouring and deepening the channel and eroding the banks downstream.



4. Unintended Damage



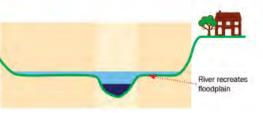
The deeper river channel and faster water flow caused by encroachment eventually leads the bank to collapse during a high water event. Structures in the river corridor are lost or damaged.



5. Reduced Flood Risk



The energy from scouring water redistributes sediments and establishes a new floodplain. With room in the river corridor for the river to move and to flood, property damage is reduced.




House placed too close to stream!

House damaged by water and erosion

Bank armoring to protect house.

Stream energy digs channel deeper.

Stream bank fails.



These steps degrade floodplain functions and make damage more likely for roads and neighbors.

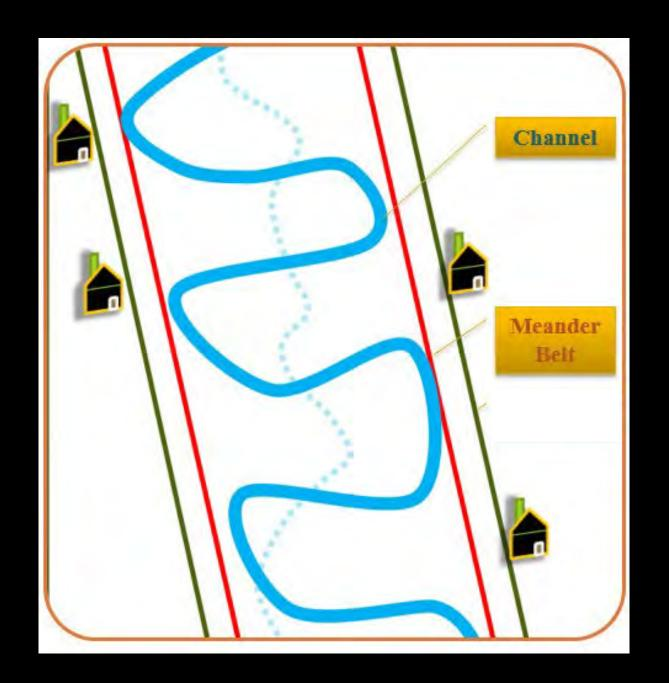
High flows cause flooding, erosion, injury and property damage

The Vicious Cycle of Escalating Costs, Risks, and Loss of Floodplain Function

In response, people fill, berm, dredge, and armor the banks to prevent further erosion



River Corridors protect us.



The River Corridor includes the meander belt and an area for a stable bank.

The River Corridor includes a 50' setback from small streams with at least a one half square mile watershed.

Flood Ready Tools

Flood Ready Atlas bit.ly/floodatlas

Room for Rivers



Don't build closer to the river than what is already there.



No Adverse Impact on the Room Needed by the River

...and still functioning!

Shadow Area	River Corridor boundary	Infill Area	River Corridor boundary			
River Channel						

How can we avoid losses due to flooding?

Develop data to identify inundation and erosion hazards.

Provide model regulations

Develop incentives for communities.

Regulations to avoid known hazards, and to not aggravate the risk to structures, families, and assets already in the hazard zone.

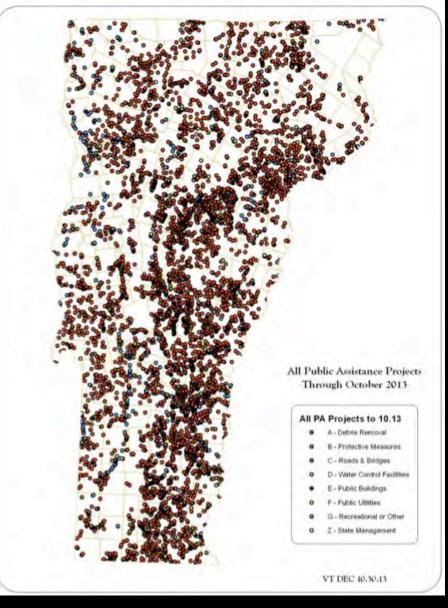
Take steps to reduce existing exposure, and

Improve emergency response.



Make a family plan.
Prepare an emergency kit.
Practice the plan.
Get insurance.
Get finances in order.
Elevate structure.
Relocate structure.







tinyurl.com/erafvt



Home

Rising Danger - Flood Costs

Community Risk Assessment

Update Your Plans

Use Natural Flood Protection

Improve Infrastructure

Find Funding

National Flood Insurance Program

Emergency Relief Assistance Fund

Hazard Mitigation Assistance

Post-Disaster Funds

Making It Happen

Get Help





Emergency Relief Assistance Fund

The Emergency Relief and Assistance Fund (ERAF) provides State funding to match Federal Public Assistance after federally-declared disasters. Eligible public costs are reimbursed by federal taxpayers at 75%. For disasters after October 23, 2014, the State of Vermont will contribute an additional 7.5% toward the costs. For communities that take specific steps to reduce flood damage the State will contribute 12.5% or 17.5% of the total cost.

Links to sections below:

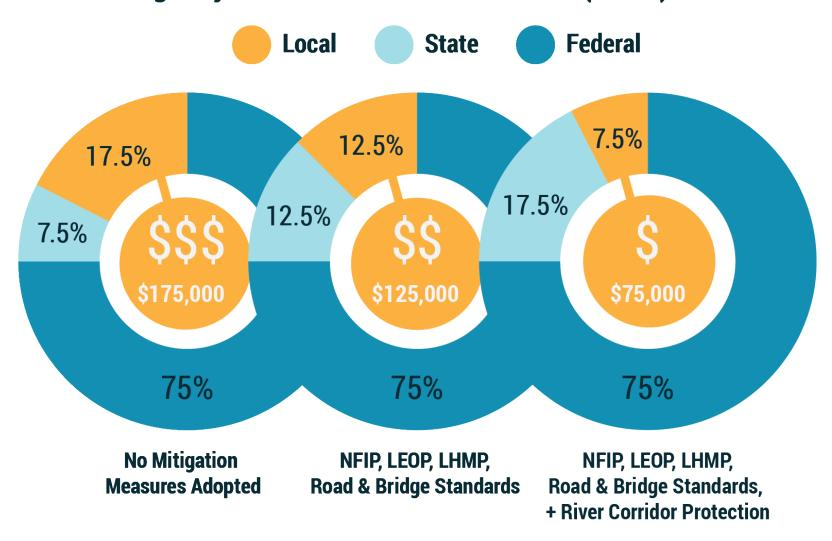
Flood Ready

State of Vermont

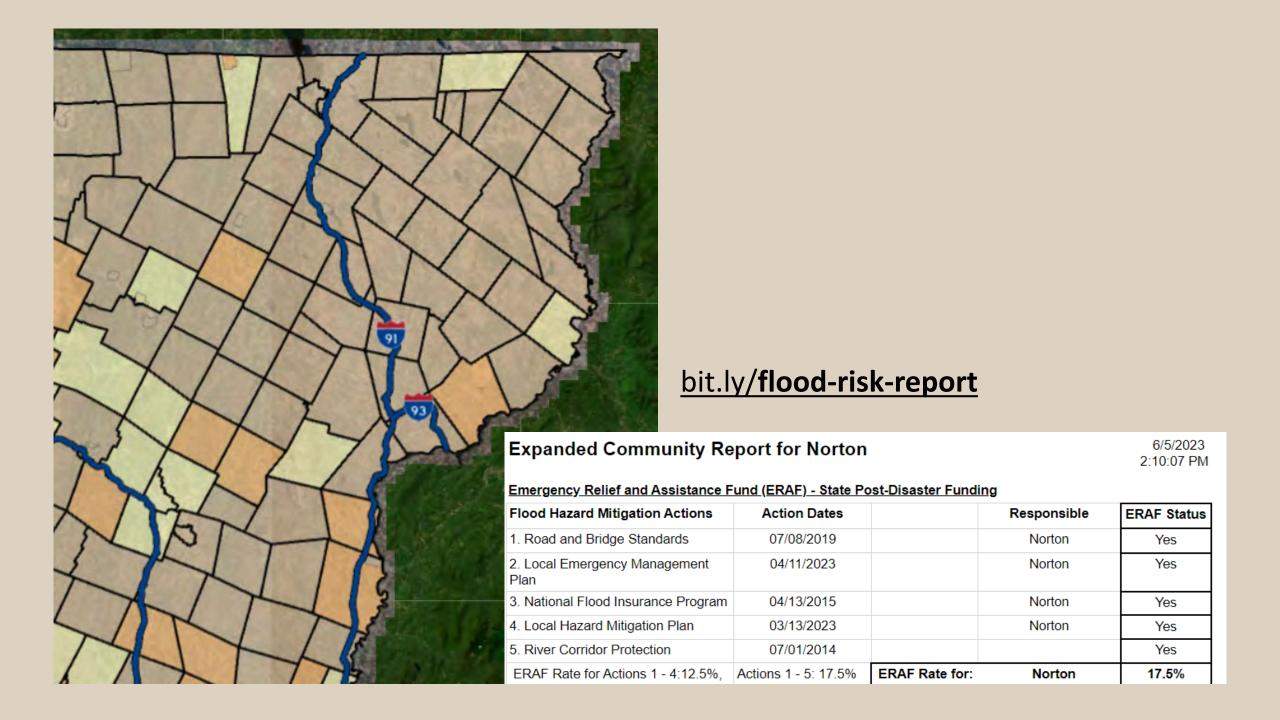
- · Letter to Vermont Select Boards
- · What specific steps can we take?
- · What has my community done?
- · How can we become more flood resilient?
- · Who administers ERAF?
- · More Resources



Emergency Relief and Assistance Fund (ERAF) Rates



In the event of a \$1,000,000 recovery project, the dollar value shown would be the town's responsibility.



Equity-Centered Process for Environmental Justice

Who is most at risk? Who is not at the table?

Meaningful engagement
Moving at the speed of trust
What can be prioritized to reduce harm?
Are we transparent and accountable?



No Adverse Impact - Model Bylaws

1. River Corridor Protection

Don't build closer than what is already there.

Leave room for rivers

2. Special Flood Hazard Area

No net fill

Lowest floor 2 feet above flood water

Let floodplains work for all of us.

Don't increase the risk for those already at risk.



bit.ly/model-regulations

- Update Municipal Plan or Local Hazard Mitigation Plan?
- Coordinate timeline Selectboard and Planning Commission
- Inclusive meaningful public engagement on plans and bylaw

- Send DRAFT bylaw to VT DEC for an NFIP Checklist
- Send the ADOPTED bylaw to VT DEC for FEMA approval well before the Prep Deadline!

bit.ly/fema-map-update



www.floodready.vt.gov (community reports)
www.floodtraining.vt.gov (map update info)
bit.ly/floodatlas (river corridor and flood maps)
bit.ly/model-regulations (model bylaws)
floodready.vermont.gov/info (handouts)

FLOOD READY VERMONT

Learn what you can do to prepare for the next flood.

floodready.vt.gov

Ned Swanberg <u>ned.swanberg@vermont.gov</u> VTDEC Flood Hazard Mapping Coordinator

COMMUNITY DATA • FRAF STATUS • HAZARD MAPS • ASSISTANCE IN UPDATING PLANS

- Municipal Officials and Communities
- Northeastern Vermont Development Association (NVDA)
 Alison Low AICP CFM <u>alow@nvda.net</u>
 Beth Torpey <u>btorpey@nvda.net</u>
 Jesse Noone <u>inoone@nvda.net</u>
- VT DEC River Corridor and Floodplain Protection Program <u>www.FloodReady.vt.gov</u>, <u>www.FloodTraining.vt.gov</u> and VTDEC <u>bit.ly/flood-manager</u>

Sacha Pealer, CFM <u>Sacha.Pealer@vermont.gov</u> Ned Swanberg, CFM <u>Ned.Swanberg@vermont.gov</u>





Ned Swanberg (DEC Rivers) - Ned.Swanberg@vermont.gov

Alison Low (NVDA) - alow@nvda.net

Sacha Pealer (DEC) Rivers - Sacha.Pealer@vermont.gov

Jesse Noone (NVDA) - jnoone@nvda.net

Beth Torpey (NVDA) - btorpey@nvda.net

Ben Copans (DEC Watershed Planner) - Ben.Copans@vermont.gov

Sarah Noyes (Flood Resilience Educator Lake Champlain) - spnoyes@uvm.edu



- Protect the room needed by the river
- Protect floodplain functions

No adverse impact