

Warning- This Data is for planning purposes only and does not replace a survey and/or engineering study. Because this map is developed from various scale sources, there may be some discrepancies between data layers.

	SFH Osmore Branch	Let Brook				ncies between data l
	in the second se	and the second sec		Multi-Family Dwelling		Paved Town Road
		are the second se	#	Single Family Home		State Forest Highway
			84	Commercial Building		Unpaved Town Highway
	1 miles			Other Building		Class 4 Town Highway
7	•		1	School		Legal Trail
N	and the second se		Θ	Fire Station		Private Road
1			血	Government Building		Streams
			İ	House of Worship	Utility	Service Areas
			•	Public Gathering Place		Green Mountain Power
			Ţ	Boat Ramp		Washington Electric Co-op
				US & State Highway		
Г 0	1 1 1 1 1 1 1 1 1 1 1 1 1 1 1 1 1 1 1 1	2	<del></del>	3 Miles		




SFH SFH SFH

SFH

## **Town of Peacham Energy Capacity Planning Map**

10/10/2019





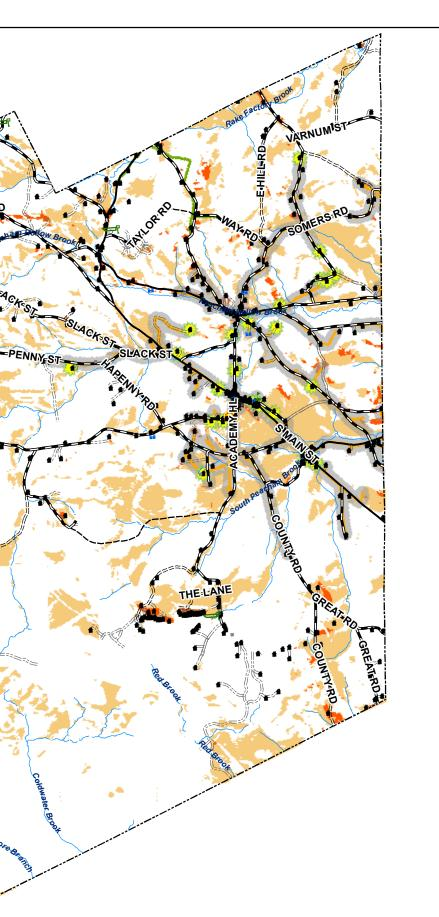
----- Due to system limitations, interconnections on this circuit may experience higher costs and delayed interconnections

Interconnections on these circuits subject to GMP TGFOV Tariff fee of \$37 per kW of AC capacity authorized by VT PUC Docket # 19-0441-TF. Interconnections on these circuits subject to GMP TGFOV Tariff fee of \$37 per kW of AC capacity authorized by VT PUC Docket # 19-0441-TF. Prime Solar

r	11	n	e	З	ο	la

No State Constraint

Possible State Constraint



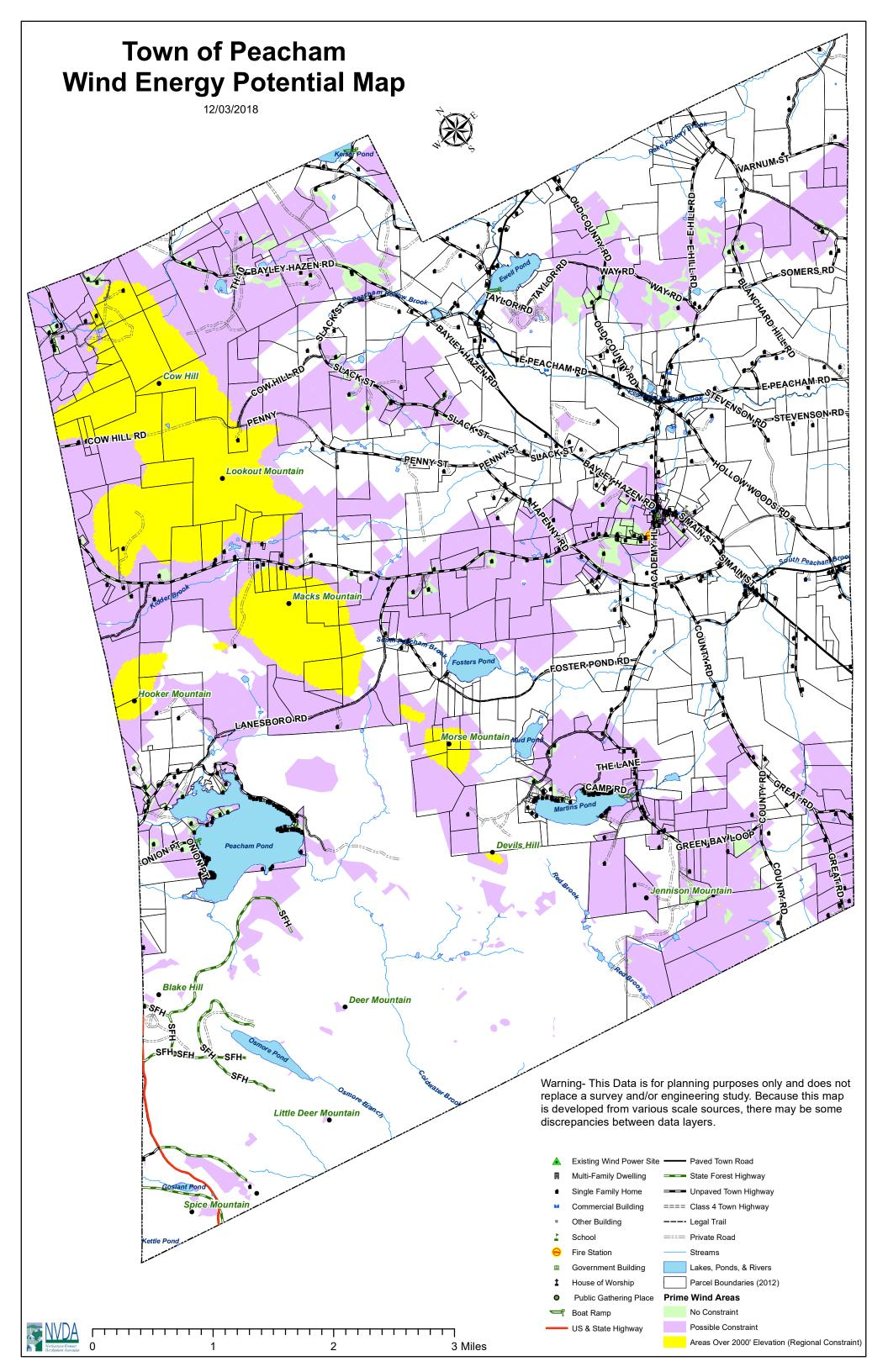


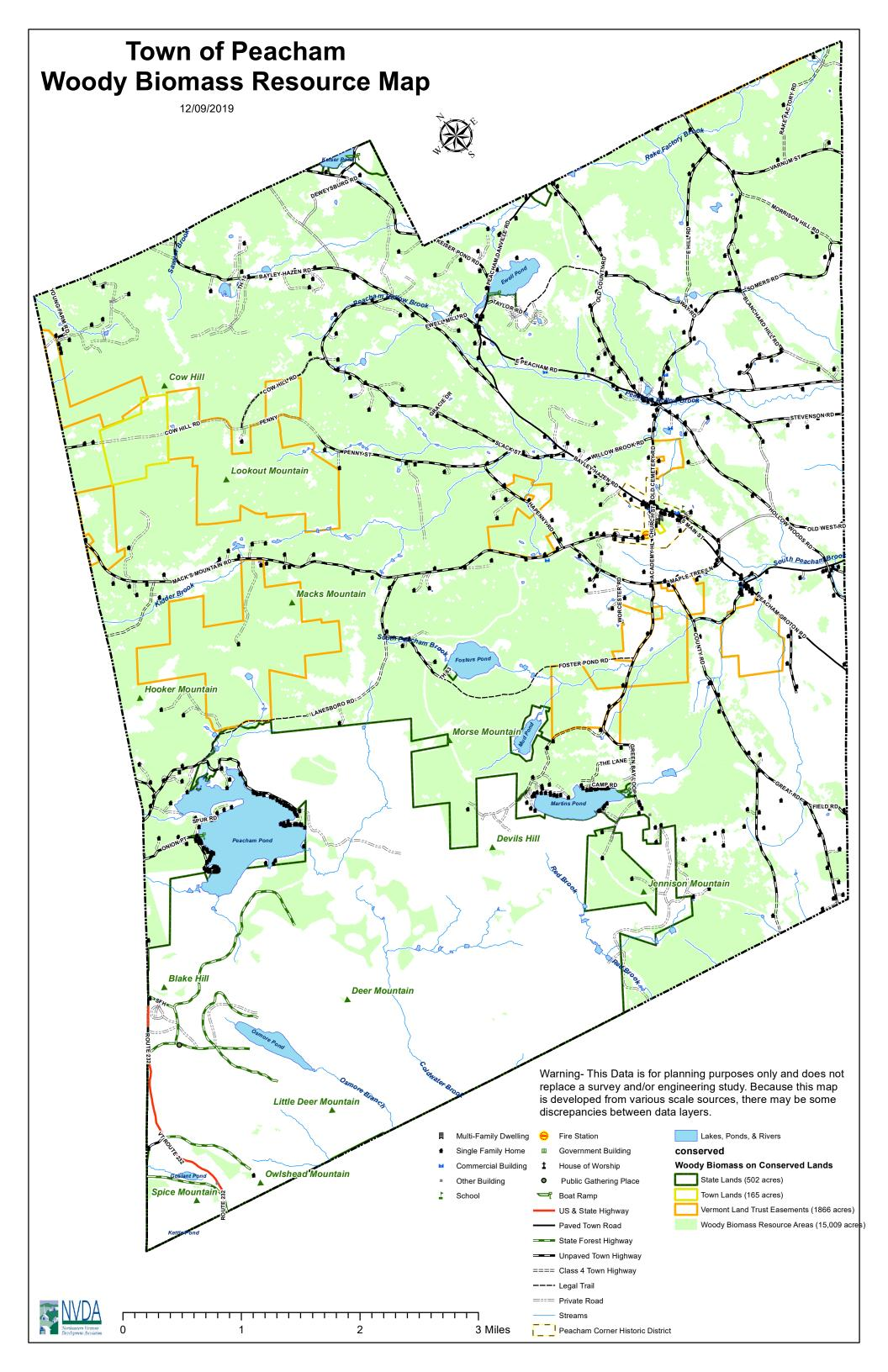
BAYLEY HAZEN RD

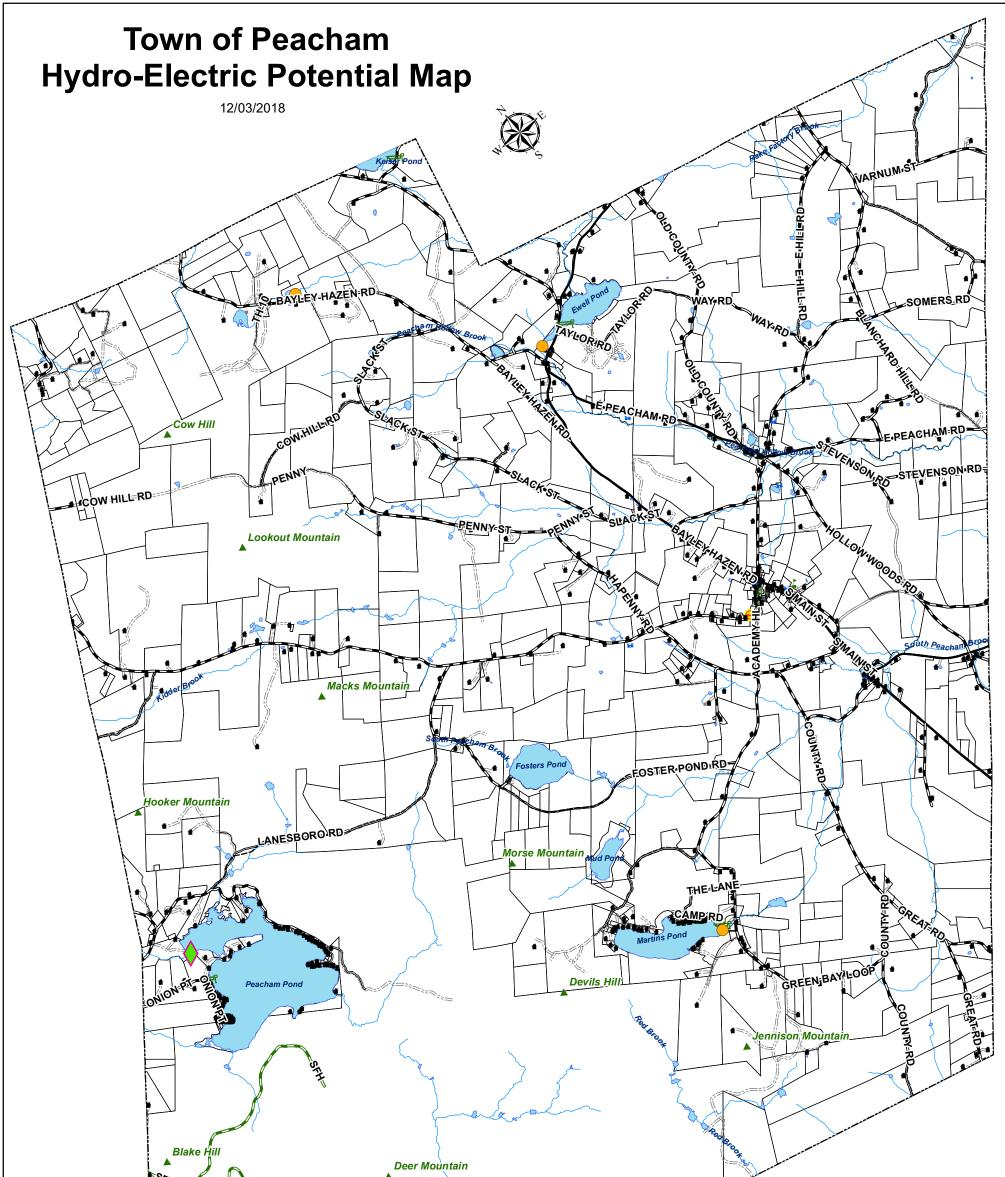
PENNY

LANESBORO RD

OW HILL RD







SFH SFH-SFH-SFHDSEH\_ `SFH<del>\_</del> Warning- This Data is for planning purposes only and does not replace a survey and/or engineering study. Because this map Little Deer Mountain is developed from various scale sources, there may be some discrepancies between data layers. Paved Town Road Existing Hydroelectric Facilities ----- State Forest Highway ---- Unpaved Town Highway Potential Hydroelectric Facilities = ant Pol ==== Class 4 Town Highway Multi-Family Dwelling Spice Mountain ---- Legal Trail Single Family Home 4 ==== Private Road Commercial Building 11 Streams Other Building Lakes, Ponds, & Rivers 1 School Parcel Boundaries (2012) Fire Station Government Building 血 House of Worship t Public Gathering Place 0 Ţ Boat Ramp . . . . . . . . . 2 3 Miles US & State Highway 1

0